National War Memorial (Including Carillon, Hall of Memories, Tomb of the Unknown Warrior, pool, steps and forecourt)
41 Buckle Street





Image: Charles Collins, 2015



War Memorial and Carillon. Photos (2006) WCC

Summary of heritage significance

- The National War Memorial is New Zealand's foremost symbolic and commemorative building and has high aesthetic value for the high-quality of its design, workmanship and materials.
- The building is a significant landmark that is sited on the northern slopes of Mount Cook (Puke Ahu) and is visible from many parts of the city and the hills around.
- The structure is associated with the First World War and successive wars in which the New Zealand armed forces have participated. It has been the focus of the nation's remembrance and the location of the main Anzac Day Ceremonies since its completion in 1932.
- The National War Memorial is New Zealand's foremost symbolic and commemorative building, a place of pilgrimage and ceremony, and of very high social value to the country. The structure has symbolic and commemorative value to members of the New Zealand Defence Force and the families of those who lost members while serving in overseas conflicts.

District Plan:	trict Plan: Map 16 reference 40	
Legal Description:	Pt Sec 1266 Town of Wellington, area A SO 36784	
Heritage Area:	No	
HPT Listed:	Category I reference 1410	
Archaeological Site:	chaeological Site: Māori site of significance	
Other Names:	Tomb of the Unknown Warrior	
Other Ivallies.	Puke Ahu (Mount Cook)	
Key physical dates:	physical dates: 1931-32	
Architect / Builder:	Architect / Builder: Architect: Gummer and Ford	
Former uses:	Memorial	
Current uses:	uses: Memorial	
	Bldg A – Bell Tower – section 124 notice served – expires	
Earthquake Prone	30/05/2022 SR 224676	
Status:	Bldg B – Podium – section 124 notice issued – expires	
	31/05/2012 SR 224677	

CityView 2012



1.0 Outline History

1.1 History

In 1924 the Government decided to replace the Dominion Museum (1865) and, in 1928, it chose a site occupied by the Mt Cook gaol on Mt Cook. The Government had been considering the building of a National War Memorial since the end of World War I and it had even voted £100,000 for the purpose in 1919. $^{\rm I}$ It decided to incorporate such a structure with the Museum.

Two years earlier the Wellington War Memorial Carillon Society was formed and in May that year they raised £10,000 to buy a 49 bell carillon. The bells were offered to the Wellington Citizen's War Memorial Committee but they declined in favour of a silent memorial, the Cenotaph, on Lambton Quay. The bells were then offered to the Government to be included in the National War Memorial.

The carillon bells were made at Gillet and Johnston in Croydon, England, with the tender being let in July 1927. While planning began on the memorial the bells were lent to the Newcastle-on-Tyne Exhibition. They were then temporarily hung in Hyde Park, before being shipped to New Zealand.

A competition for the design of the National Museum and National War Memorial took place in 1929. The winner was the firm of Gummer and Ford. The permit to build the war memorial was granted on 30 March 1931 and work was completed in April the following year. 2 The contractor was P. Graham and Sons of Christchurch and the estimated cost was £18,500. 3 The structure was dedicated by the Rev. Dr T.H. Sprott on Anzac Day, 1932.

The lower south face of the carillon, and its interior, were left unfinished to allow the building of the Hall of Memories later. The Depression and World War II intervened and it was not until 1949 that plans for the hall were completed, again by Gummer and Ford. Work did not start until 1960 and the building was not completed and opened until 1964. The contractors, 30 years on, were again P. Graham and Sons. The carillon tower was restored in 1981 and, in 1985 the bells were restored and augmented with 16 treble bells, to bring the total number to 65. The original specification was 69. The whole complex was rededicated by Queen Elizabeth II on 26 February 1986.

On 11 November 2004 the remains of an unidentified New Zealander who died during the First World War were interred in the Tomb of the Unknown Warrior which was designed by Kingsley Baird.⁶

 $^{^{\}rm I}$ W.A Glue, National War Memorial, (Wellington: Department of Internal Affairs Historical Publications Branch, 1986), p.9.

 $^{^2}$ '7 Buckle Street, Specifications and plans for the erection of Carillon,' 30 March 1931, 00056:119:B10786, Wellington City Archives.

³ Ibid.

⁴ Glue, National War Memorial, P.22.

⁵ History taken from: Wellington City Council, "National War Memorial and Carillon," *Wellington Heritage Building Inventory 2001: Non-Residential Buildings.* (Wellington City Council, 2001), BUCK1.

 $^{^{\}rm 6}$ Editor, Ministry for Culture and Heritage website, 'Tomb of the Unknown Warrior,' accessed 22 August 2012,

 $[\]frac{http://www.mch.govt.nz/nz-identity-heritage/national-war-memorial/tomb-unknown-warrior.}{}$

The War Memorial and Carillon continues to play an important role in New Zealand society. It stands as a permanent tribute to those New Zealanders who have been killed in overseas conflicts and therefore allows younger generations to reconnect with the past so that the fallen soldiers and the horrors of war are not forgotten.

The area to the north of the Carillon and War Memorial is currently being redeveloped to form the National War Memorial Park. The park will be a large open space and has been designed to suit the commemorative ceremonies planned for the Centenary of the First World War. State Highway 1 will be diverted into a tunnel and the space above ground will be re-configured to form a park with views across the city. The park should be completed in time for the Anzac Day 2015 commemorations. The Carillon is currently scaffolded and is undergoing maintenance and repair work that includes some seismic strengthening of the tower (2013). ⁷



Carillon dedication, 1932. Smith, Sydney Charles, 1888-1972: Photographs of New Zealand. Ref: 1/1-020293-G. Alexander Turnbull Library, Wellington, New Zealand.

-

⁷ SR 224677



2013 - Concept plan for the National War Memorial Park⁸



2013 - Concept sketch of the Australian War Memorial as seen from the steps of the War Memorial⁹

 $^{^8}$ 'National Memorial Park' Ministry for Culture and Heritage website accessed April 2013 $\underline{\text{http://www.mch.govt.nz/nz-identity-heritage/national-war-memorial/national-wa$ memorial-park

9 Ibid

1.2 Timeline of modifications

1931	Wellington Memorial Carillon Tower	(00056:119:B10786)
2004	Tomb of the Unknown Warrior	(00078:1330:117186)
	Building upgrade with new draining an	d water services
		(00078:1502:115795)
2007	Replace existing mezzanine gallery floo	r in foyer to strengthen structure and
	install historic pipe organ	(00078:2963:158465)
2012	Access stair and platform upgrades with	nin the Bell Tower and some seismic
	strengthening SR 246963	
2013	Construction of the National War Mem	orial Park

1.3 Occupation history

1931 Crown

1.4 Architect

Gummer and Ford

The architectural partnership of Gummer and Ford was established in 1923, and became one of national importance. William Henry Gummer (1884-1966) was articled to W.A. Holman, an Auckland architect, and was elected as an Associate of the Royal Institute of British Architects in 1910. In the period 1908-1913 he travelled in the United Kingdom, Europe and the United States. During this time he worked for Sir Edwin Lutyens, leading English architect of the time, and for Daniel Burnham in Chicago. Burnham was a major American architect and one of the founders of the influential Chicago School of Architecture. Gummer joined the firm of Hoggard and Prouse of Auckland and Wellington in 1913. In 1914 he was elected a Fellow of the New Zealand Institute of Architects, was president of the Institute from 1933-34 and was later elected a life member.

Charles Reginald Ford (1880- 1972) was born in England and served in the Royal Navy. He was later with Captain Scott's 1901-1904 expedition to Antarctica. He trained as an architect working in Wanganui as an engineer. In 1926 he wrote the first treatise on earthquake and building construction in the English language. Ford was president of the New Zealand Institute of Architects from 1921-22. Buildings designed by the partnership include the State Insurance Building Wellington, (1940) the Dilworth Building (1926), the Guardian Trust Building and the Domain Wintergardens (1921 and 1928), all in Auckland, and the Dominion Museum (1936) in Wellington.

Gummer and Ford were awarded Gold Medals from the New Zealand Institute of Architects for the designs of Auckland Railway Station and Remuera Library. Gummer was one of the most outstanding architects working in New Zealand in the first half of this century and was responsible for the stylistically and structurally advanced Tauroa (1916), Craggy Range (1919), Arden (1926), and Te Mata (1935) homesteads at Havelock North. ¹⁰

2.0 Physical description

¹⁰ New Zealand Historic Places Trust Professional Biographies, 'Gummer and Ford,' accessed 25 September 2012,

 $[\]frac{http://www.historic.org.nz/corporate/registersearch/ProfessionalBio/Professional.aspx?CPN}{ame=Gummer+\ amp\ +Ford}$

2.1 Architecture

The National War Memorial and Carillon is New Zealand's foremost symbolic and commemorative building. It consists, principally, of a campanile (bell tower), and a base below which holds the Hall of Memories, a shrine of remembrance commemorating the sacrifices of war. Although the Hall was completed almost 30 years after the Carillon, the two are similar in design terms.

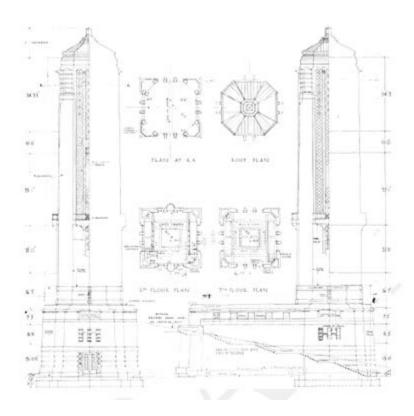
The Carillon is essentially an Art Deco design, with a Classical emphasis at the lower levels. It was designed as a sister to the Peace Tower Carillon in the Ottawa Parliament Buildings, Canada. It houses 65 bells and rises to a height of 50.6 metres. A lion-headed fountain carved by R.O. Gross forms part of a grand staircase which leads to the campanile on the north-facing slope of Mt Cook.

The campanile itself consists of a marble base and a slightly tapering tower, with four almost identical facades of grey marble and buff-coloured cement plaster. Recessed precast concrete grills, three to each facade, allow music from the bells to pass through the upper tower. The abstract, zigzag pattern of these trellises becomes increasingly intricate as the tower rises and appears to accentuate the height of the structure. The capitals of the campanile are formed of five semi-circular copper louvres at each of the four chamfered corners, above which a dentilled pavilion roof is topped with the 'lamp of remembrance.'

The Hall of Memories is approached through an octagonal vestibule in the base of the carillon tower. On the east and west walls, the various battlefields of the two world wars are inscribed on panels of Hanmer marble. The hall itself is approached through bronze entry gates and has, as a focal point, a statuary group in bronze on a white pedestal in the apse at the south end. Six recesses on either side of the hall have been designed as small chapels to commemorate the different arms of the forces in which New Zealanders served.

At the time the carillon was built it was the most prominent landmark in the city. It has lost some of this prominence but still makes a distinct contribution to the character of the city, particularly when viewed from the surrounding hills. ¹¹

¹¹ Architecture taken from: Wellington City Council, 'National War Memorial and Carillon,' *Wellington Heritage Building Inventory 2001: Non-Residential Buildings* (2001), BUCK1.



Plans for the War Memorial carillon tower, 30 March 1931, 00056:119:B10786, Wellington City Archives.

2.2 Materials

- Concrete
- Hanmer Marble
- Mount Summers limestone
- Canaan Marble

2.3 Setting

The War Memorial and Carillon is located on the northern slopes of Mount Cook, Wellington and over looks Buckle Street. From Buckle Street a series of steps lead up to the memorial while two access roads from Buckle Street loop around to the back of the memorial. Behind the memorial, stands the former National Museum and Art Gallery which is now part of Massey University. On both its western and eastern sides the memorial is surrounded by trees. These separate it from the former Mount Cook police barracks to the east and the grounds of the former Defence depot building to the west. Because of its height and its position on the slopes of Mount Cook, the tower of the memorial is visible from many parts of Wellington.

3.0 References

Glue, W.A. *National War Memorial*. Wellington: Department of Internal Affairs Historical Publications Branch, 1986.

New Zealand Historic Places Trust. Professional Biographies. 'Gummer and Ford.' Accessed 25 September 2012.

 $\frac{http://www.historic.org.nz/corporate/registersearch/ProfessionalBio/Professional.a}{spx?CPName=Gummer+\ amp\ +Ford.}$

Wellington City Council. "National War Memorial and Carillon." *Wellington Heritage Building Inventory 2001: Non-Residential Buildings.* Wellington City Council, 2001. BUCK1.

Editor, Ministry for Culture and Heritage website. 'Tomb of the Unknown Warrior.' Accessed 22 August 2012. http://www.mch.govt.nz/nz-identity-heritage/national-war-memorial/tomb-unknown-warrior.

Wellington City Archives

'7 Buckle Street, Specifications and plans for the erection of Carillon.' 30 March 1931. 00056:119:B10786. Wellington City Archives.

Criteria for assessing cultural heritage significance

Cultural heritage values

Aesthetic Value:

Architectural: Does the item have architectural or artistic value for characteristics that may include its design, style, era, form, scale, materials, colour, texture, patina of age, quality of space, craftsmanship, smells, and sounds?

The National War Memorial is New Zealand's foremost symbolic and commemorative building and has high aesthetic value for the high-quality of its design, workmanship and materials.

Townscape: Does the item have townscape value for the part it plays in defining a space or street; providing visual interest; its role as a landmark; or the contribution it makes to the character and sense of place of Wellington?

The building is a significant landmark that is sited on the northern slopes of Mount Cook (Puke Ahu) and is visible from many parts of the city and the hills around.

Group: Is the item part of a group of buildings, structures, or sites that taken together have coherence because of their age, history, style, scale, materials, or use?

The structure was built in conjunction with the former National Museum and Art Gallery (1932-36). Together the two structures lie on a formal axis that was originally planned to extend into a tree lined boulevard to Courtenay Place.

Historic Value:

Association: Is the item associated with an important person, group, or organisation?

The structure is associated with the New Zealand Defence Force and the soldiers who died while serving in the First World War.

Association: Is the item associated with an important historic event, theme, pattern, phase, or activity?

The structure is associated with the First World War and successive wars in which the New Zealand armed forces have participated. It has been the focus of the nation's remembrance and the location of the main Anzac Day Ceremonies since its completion in 1932.

Scientific Value:

Archaeological: Does the item have archaeological value for its ability to provide scientific information about past human activity?

There was pre-1900 human activity on this site.

Educational: Does the item have educational value for what it can demonstrate about aspects of the past?

Technological: Does the item have technological value for its innovative or important construction methods or use of materials?

Social Value:

Public esteem: Is the item held in high public esteem?

The structure is held in high public esteem.

Symbolic, commemorative, traditional, spiritual: Does the item have symbolic, commemorative, traditional, spiritual or other cultural value for the community who has used and continues to use it?

The National War Memorial is New Zealand's foremost symbolic and commemorative building, a place of pilgrimage and ceremony, and of very high social value to the country. The structure has symbolic and commemorative value to members of the New Zealand Defence Force and the families of those who lost members while serving in overseas conflicts.

Identity/Sense of place/Continuity:

Is the item a focus of community, regional, or national identity? Does the item contribute to sense of place or continuity?

The structure is the site of New Zealand's Anzac Day dawn service and the Tomb of the Unknown Warrior. Therefore it is a place of national identity.

Sentiment/Connection: Is the item a focus of community sentiment and connection?

The building is the national memorial to those New Zealanders who died while serving in the armed forces, the structure has sentimental value to people on a national level.

Level of cultural heritage significance

Rare: Is the item rare, unique, unusual, seminal, influential, or outstanding?

The building is the only National War Memorial for New Zealand.

Representative: Is the item a good example of the class it represents?

Authentic: Does the item have authenticity or integrity because it retains significant fabric from the time of its construction or from later periods when important additions or modifications were carried out?

The structure has retained a significant amount of its original fabric and therefore it has authenticity.

Local/Regional/National/International

Is the item important for any of the above characteristics at a local, regional, national, or international level?

The building has national significance as the national memorial to those New Zealanders who died while serving in the armed forces, and is the focus for the country's remembrance services and for the Anzac Day commemorations. It also has some significance on an international level as it was built as a 'sister' to the Peace Tower Carillon in the Ottawa Parliament Buildings.

4.0 Appendix

Research checklist (desktop)

Source	Y/N	Comments
1995 Heritage Inventory		
2001 Non-Residential heritage Inventory	Y	
WCC Records – building file	Y	
WCC Records – grant files (earthquake strengthening,		
enhancement of heritage		
values)		
Research notes from 2001 Non-Residential heritage		
Inventory		
Plan change?		
Heritage Area Report		
Heritage Area Spreadsheet		
Heritage items folder		
(electronic)		
HPT website	Y	
HPT files		
Conservation Plan	Y	
Searched Heritage Library (CAB 2)		

Background research



Woman and Anzac Day wreaths, Wellington Cenotaph war memorial, 1945. Pascoe, John Dobree, 1908-1972: Photographic albums, prints and negatives. Ref: 1/4-001598-F. Alexander Turnbull Library, Wellington, New Zealand.



National War Memorial Carillon, Buckle Street, Wellington, 1936. New Zealand Free Lance: Photographic prints and negatives. Ref: 1/2-100835-G. Alexander Turnbull Library, Wellington, New Zealand.